

North Tryon Vision & Implementation Plan



































































Background



2020 Vision Plan Focus Area

- More detailed planning
- Development strategy
- A great destination built around arts, cultural & education venues



Study Area & Plan Purpose



- 1. Development strategy
- 2. Collective vision for art, cultural & civic facilities
- 3. Urban design framework



North Tryon Momentum





- First Ward Park
- Blue Line extension with new 9th Street
 Station
- Skyhouse apartment towers
- Levine Properties urban village including hotel & housing
- Carolina Theatre redevelopment



Great cities create the context for tomorrow's vibrancy



- Peerless opportunity
- Timing is important
- Balance long-term stability with short-term activation



North Tryon is a place...

Where curiosity begins.

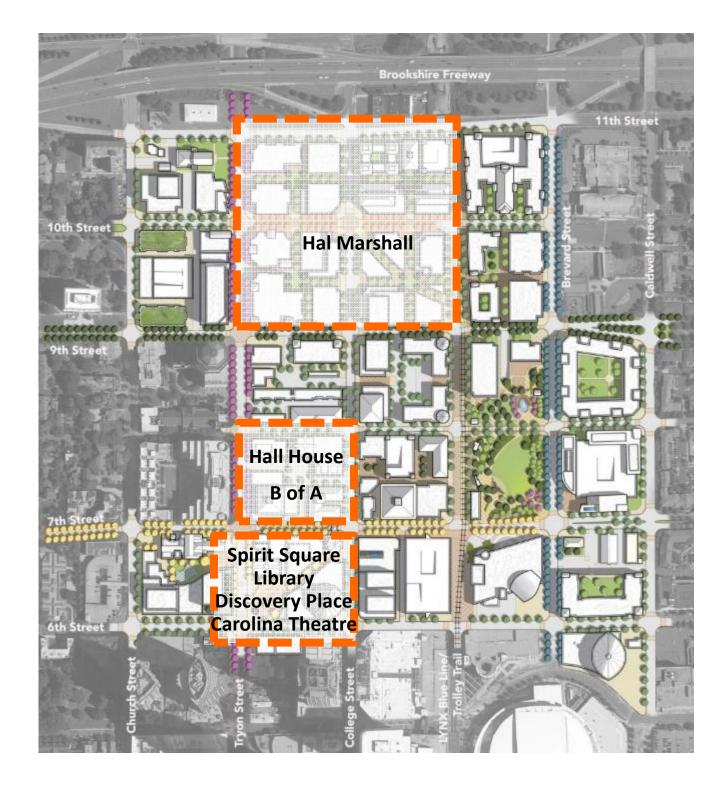
Knowledge is advanced.

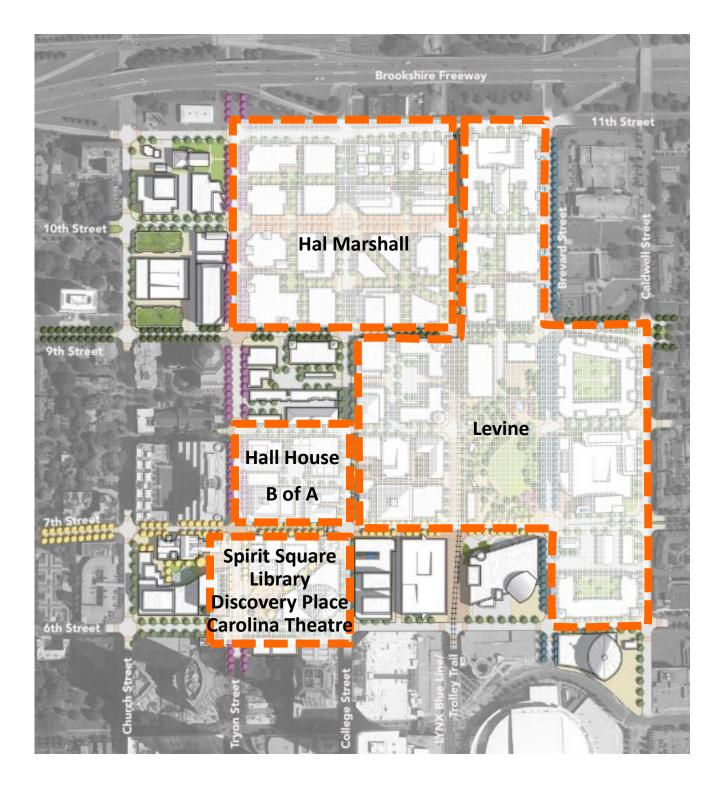
Innovation lives.

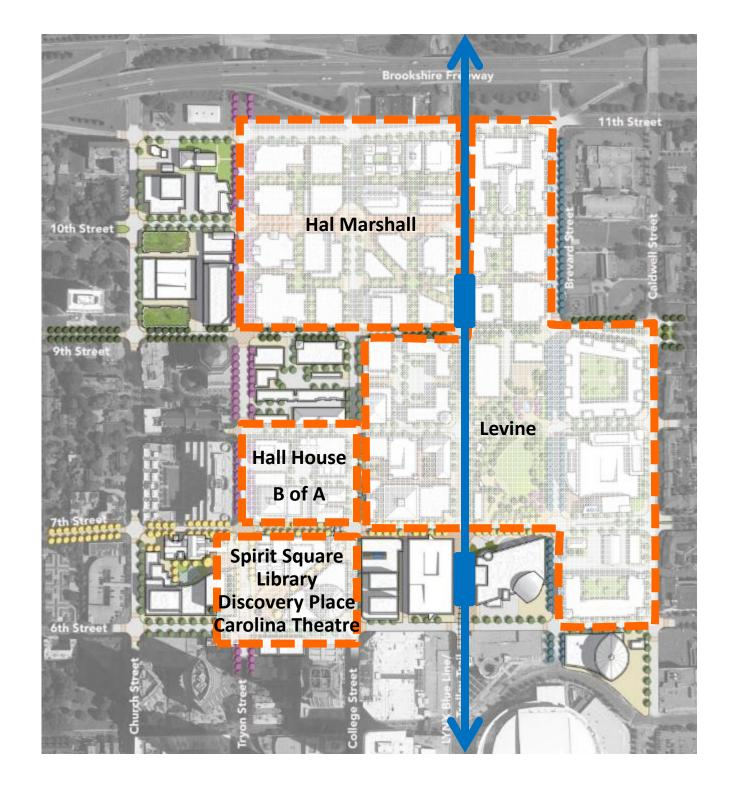












Two Block Strategy Library | Spirit Square | Hall House



- Center stage for collaborative programming
- Innovative public gathering space
- State-of-the-art technology for "plug and play" experiences



Sixth & Tryon Steering Committee




- Building on the Main Library
 Reinvention Committee's work
- Scope expanded to the full block
- Engaged DaVinci Development to recommend executable development strategy
- Moving forward with geotechnical testing, consolidation of the developable entity



Carolina Theatre



Discovery Place



Looking North on Tryon at 6th



Tryon Street Renderingwith Parklets



Tryon Street Rendering with Parklets & Street Festival



Hal Marshall site



- Small-scale & comfortable urban design
- Premier TOD site in the city
- Connect North Tryon to Applied Innovation Corridor
- Bridge Fourth & First Wards



Hal Marshall Site Analogs

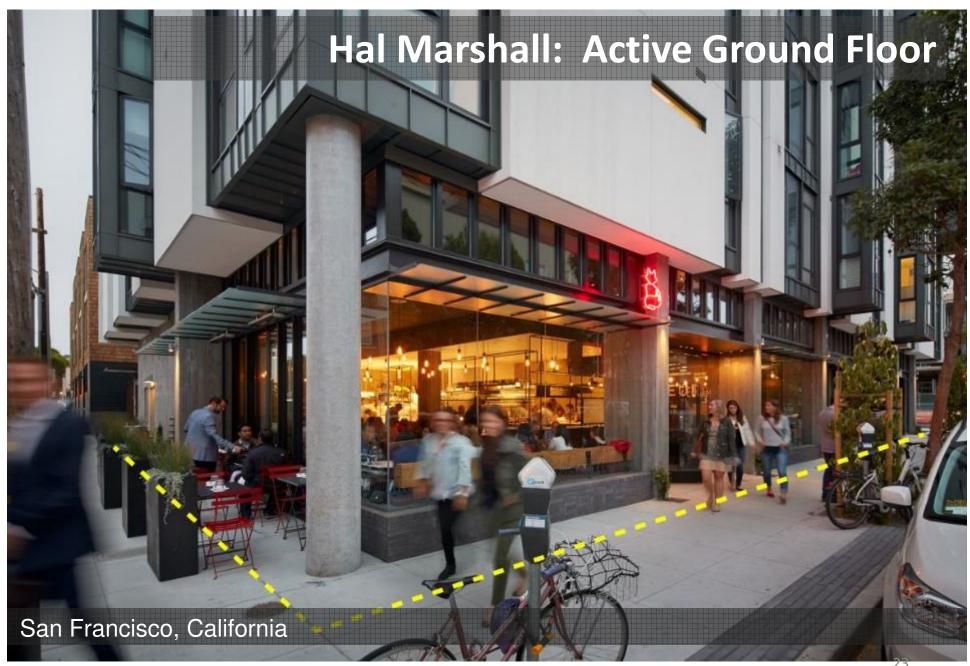






Hal Marshall Site Analogs












Levine Properties



- Extreme mixed use
- Housing units: ownership/rental opportunities
- Market Street: premier retail
 corridor that serves First Ward
 Park, Blue Line riders, offices
 & residents
- Opportunity for shared parking across all Levine-controlled sites



Looking East on 9th between Tryon & College





Looking East on 9th between Tryon & College





Looking East on 10th between Church & Tryon

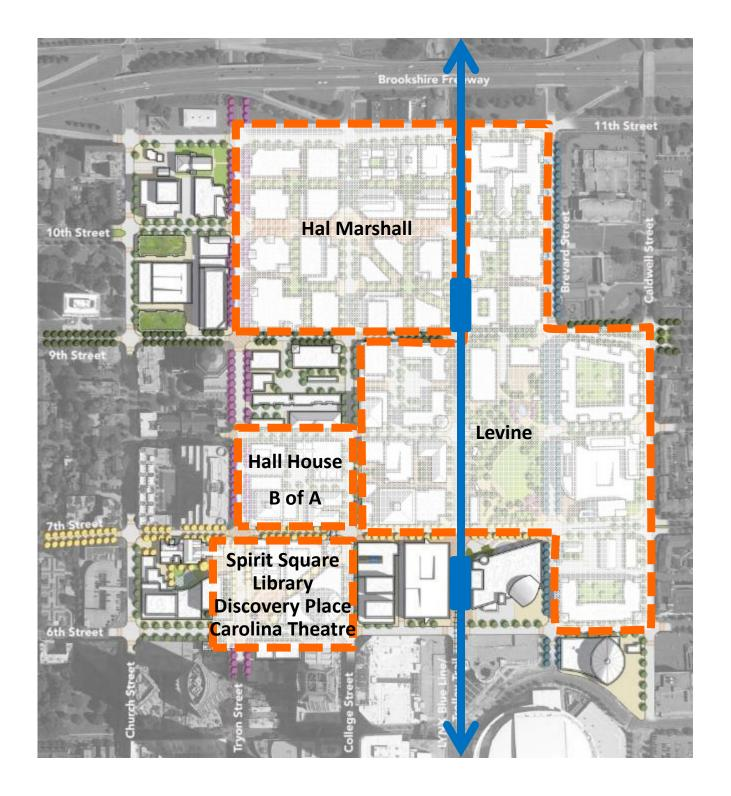




Looking East on 10th between Church & Tryon







Top Five Strategies



- 1. Implementation organization
- 2. Interim programming & activation
 - Underutilized & vacant space
- 3. Lighting & public art
- 4. Coordinated, shared district parking strategy
- 5. Development Standards

